

© National Roads Authority (NRA) 2024. This drawing is confidential and the copyright in it is owned by NRA. This drawing must not be either loaned, copied or otherwise reproduced in whole or in part or used for any purpose without the prior permission of NRA. Transport Infrastructure Ireland (TII) is an operational name of the National Roads Authority.

© Bluesky International Ltd. © National Mapping Division of Tailte Éireann CYAL50380562. All elevations are in metres and relate to Geoid Model (OSGM02) Malin Head as defined by existing Project Control. All Co-ordinates are in Irish Transverse Mercator Grid (ITM) as defined by VRS active GNSS station Tallaght College (TLLG).

# Legend

#### Luas Finglas

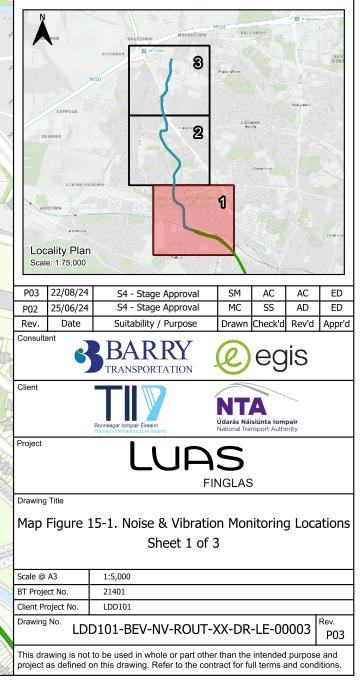
- Proposed Scheme Alignment
- O Proposed New Luas Stops
- Proposed Park & Ride Site
- ----- Extent of Proposed Works Boundary

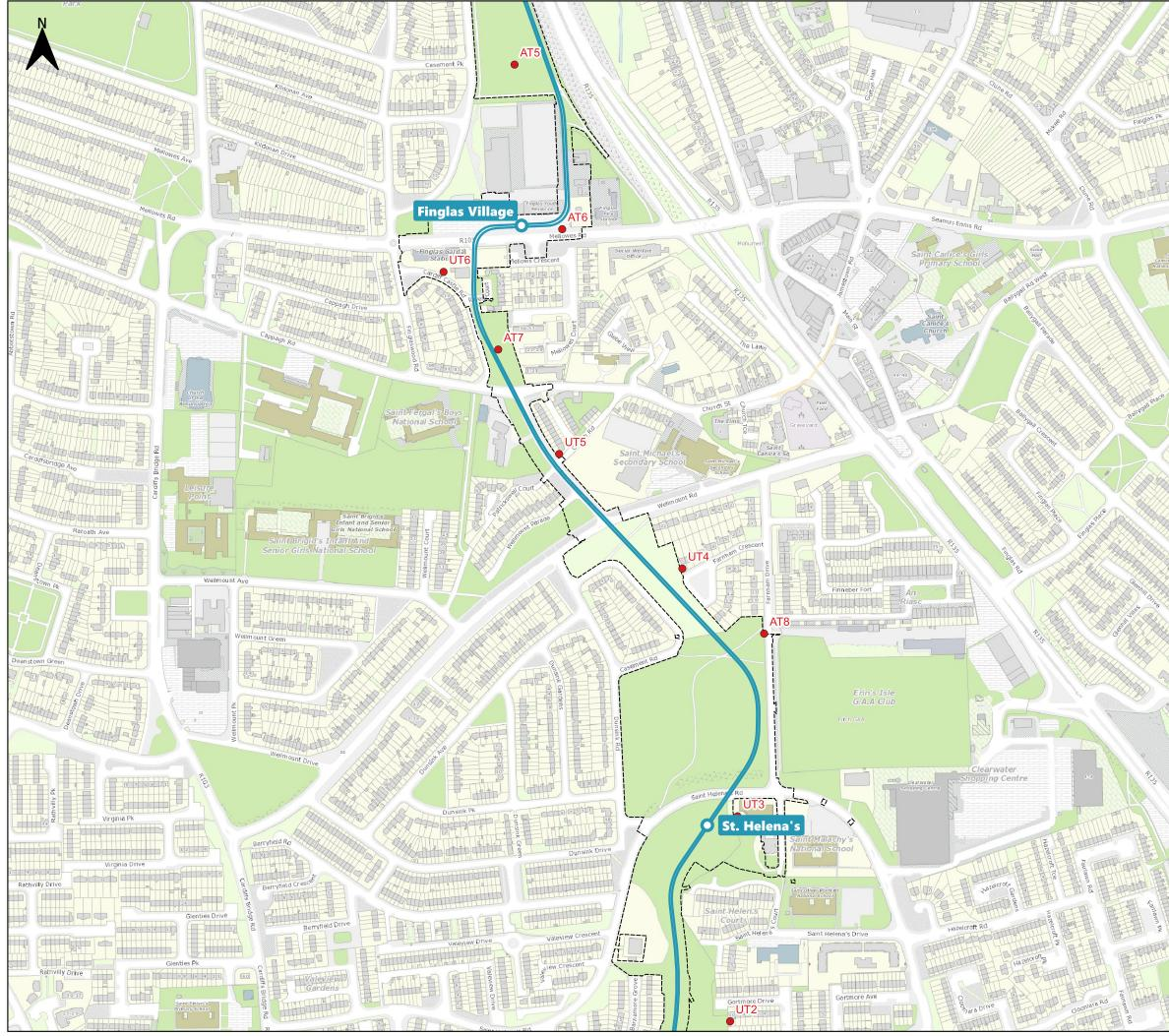
## **Existing Luas Lines**

- Green Line
- O Existing Luas Stops

## **Noise & Vibration Monitoring**

Survey Locations





© National Roads Authority (NRA) 2024. This drawing is confidential and the copyright in it is owned by NRA. This drawing must not be either loaned, copied or otherwise reproduced in whole or in part or used for any purpose without the prior permission of NRA. Transport Infrastructure Ireland (TII) is an operational name of the National Roads Authority.

© Bluesky International Ltd. © National Mapping Division of Tailte Éireann CYAL50380562. All elevations are in metres and relate to Geoid Model (OSGM02) Malin Head as defined by existing Project Control. All Co-ordinates are in Irish Transverse Mercator Grid (ITM) as defined by VRS active GNSS station Tallaght College (TLLG).

## Legend

#### Luas Finglas

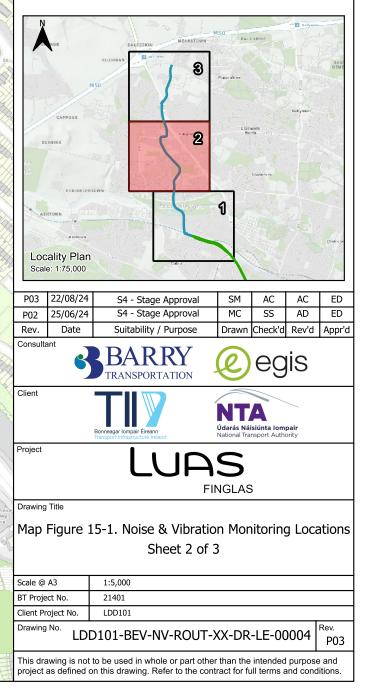
- Proposed Scheme Alignment
- O Proposed New Luas Stops
- Proposed Park & Ride Site
- ----- Extent of Proposed Works Boundary

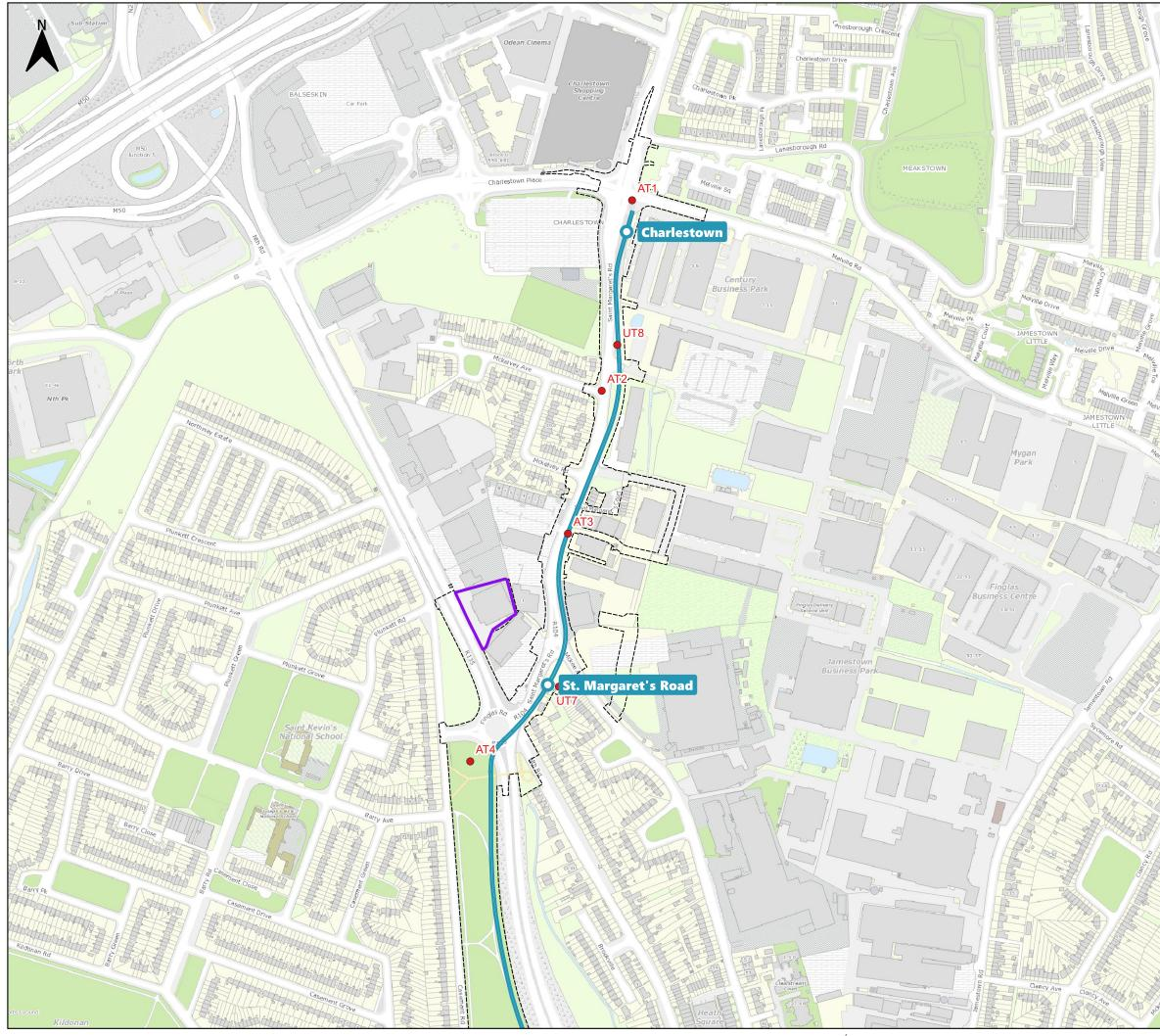
# **Existing Luas Lines**

- Green Line
- O Existing Luas Stops

# **Noise & Vibration Monitoring**

Survey Locations





© National Roads Authority (NRA) 2024. This drawing is confidential and the copyright in it is owned by NRA. This drawing must not be either loaned, copied or otherwise reproduced in whole or in part or used for any purpose without the prior permission of NRA. Transport Infrastructure Ireland (TII) is an operational name of the National Roads Authority.

© Bluesky International Ltd. © National Mapping Division of Tailte Éireann CYAL50380562. All elevations are in metres and relate to Geoid Model (OSGM02) Malin Head as defined by existing Project Control. All Co-ordinates are in Irish Transverse Mercator Grid (ITM) as defined by VRS active GNSS station Tallaght College (TLLG).

# Legend

#### Luas Finglas

- Proposed Scheme Alignment
- O Proposed New Luas Stops
- Proposed Park & Ride Site
- ----- Extent of Proposed Works Boundary

#### **Existing Luas Lines**

- Green Line
- O Existing Luas Stops

#### Noise & Vibration Monitoring

Survey Locations

